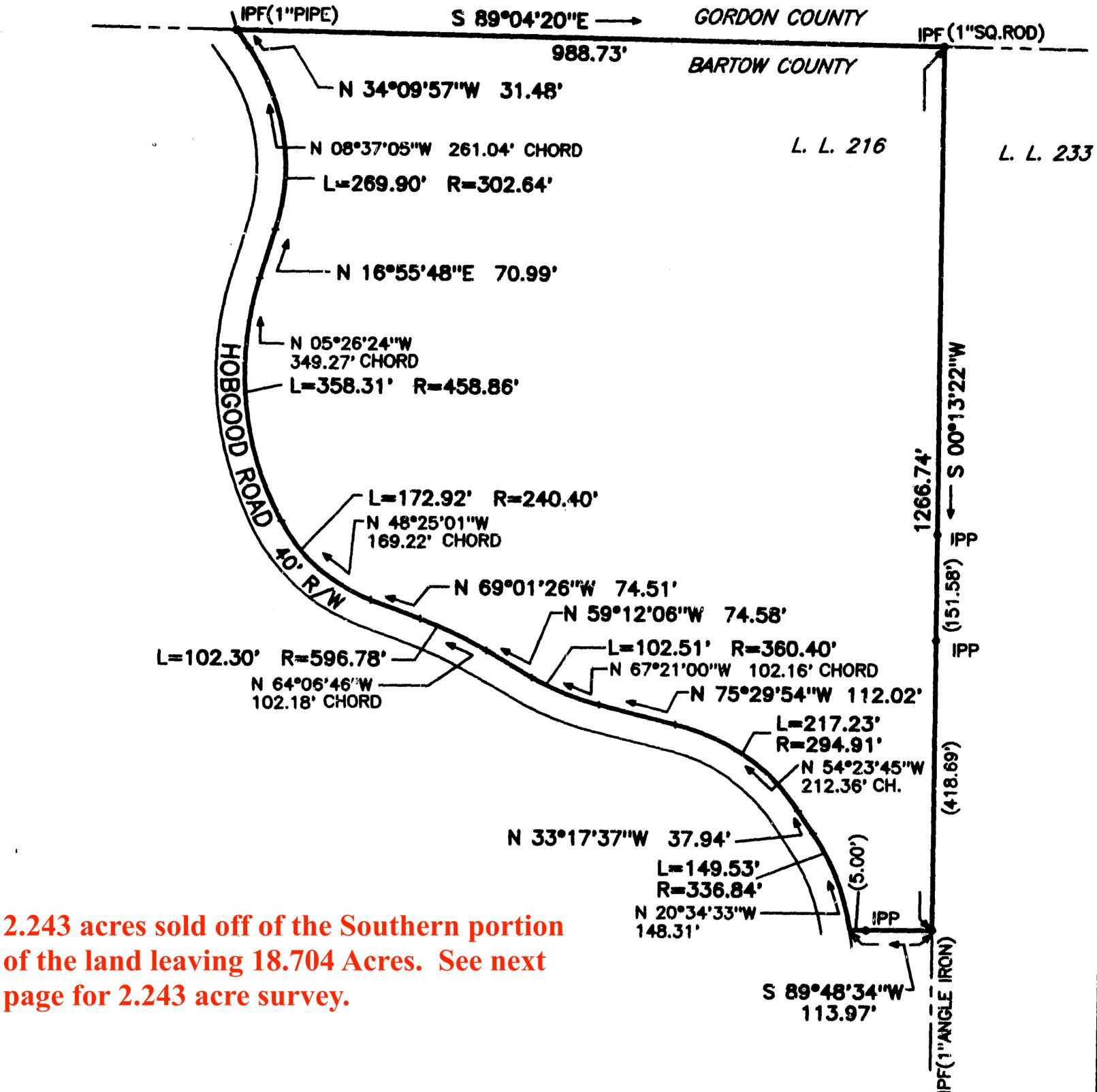
SURVEY FOR BRITT ANTHONY GILMER PROPERTY IN LAND LOT 216. RKS OFFICE SUPERIOR COURT 6th DISTRICT, 3rd SECTION, Filed for record this ___ BARTOW COUNTY, GEORGIA Recorded in Plet record No. TOTAL AREA = 20.947 ACRES Page 129 the day of 2002 GARY BELL, Clerk IPF(1"PIPE) \$ 89°04'20"E ----988.73' N 34°09'57"W 31.48'



FIELD TRAVERSE: CLOSURE; ONE FOOT IN 20,000 FEET USING A LIETZ SET 3. ANGULAR ERROR; 0°00'09" PER ANGLE POINT USING A LIETZ SET 3. ADJUSTED; USING THE COMPASS RULE,

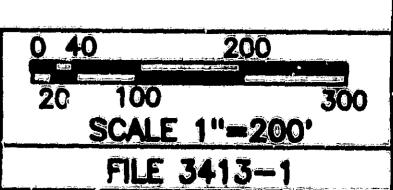
NOSTE TESOS SMITH & SMITH LAND SURVEYORS, P.C. 2 SOUTH AVENUE, CARTERSVILLE, GA. 30120 PHONE 770-382-0457

REGISTERED LAND SURVEYOR No. 1803


3413-1.CRD.PL1
NOTE: IRON PINS ARE (1/2"RE-BAR)
EXCEPT AS SHOWN.

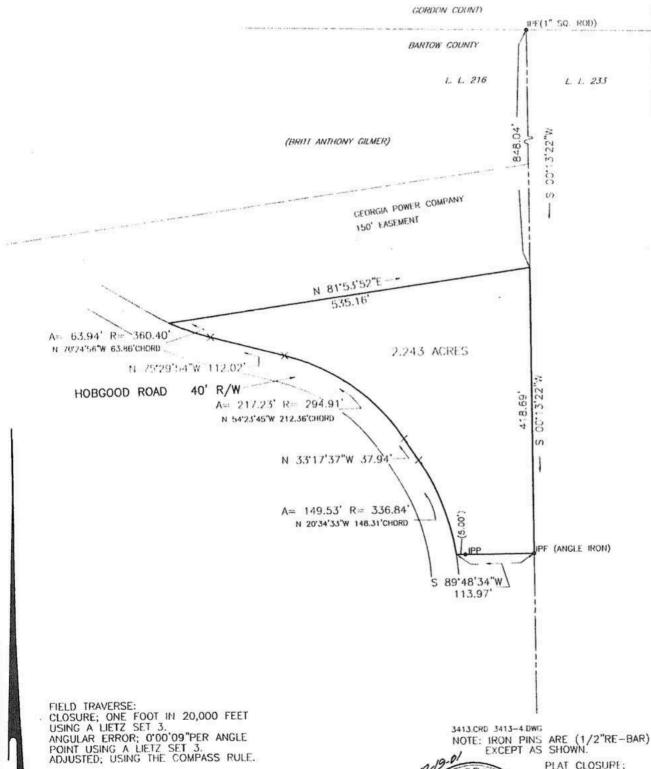


DECEMBER 19, 2001



SURVEY FOR BRYAN T. GILMER PROPERTY IN LAND LOT 216 6th DISTRICT, 3rd SECTION BARTOW COUNTY, GEORGIA





NORTH MAG.

REGISTERED LAND SURVEYOR No. 1803 | R/W - RIGHT OF WAY | R - RADIUS LP LIGHT |
PP - IRON PIN PLACED	X - X - FENCE				
PF - IRON PIN FOUND	LAND LOT LINE				
CHORD	CHORD	CHORD	CHORD		
CHORD	CHORD	CHORD	CHORD		
CHORD	CHORD	CHORD	CHORD		
CHORD	CHORD	CHORD	CHORD		
CHORD	CHORD	CHORD	CHORD		
CHORD	CHORD	CHORD	CHORD	CHORD	
CHORD	CHORD	CHORD	CHORD		
CHORD	CHORD	CHORD	CHORD		
CHORD	CHORD	CHORD	CHORD		
CHORD	CHORD	CHORD	CHORD		
CHORD	CHORD	CHORD	CHORD		
CHORD	CHORD	CHORD	CHORD	CHORD	
CHORD	CHORD	CHORD	CHORD	CHORD	
CHORD	CHORD	CHORD	CHORD	CHORD	CHORD
CHORD					
CHORD	OR A- LENGTH OF CURVE PP. POWER POLE				

R - RADIUS LP - LIGHT POLE

SMITH & SMITH LAND SURVEYORS, P.C.

2 SOUTH AVENUE, CARTERSVILLE, GA. 30120 PHONE 770-382-0457

EORGIA

EGISTERE

6. D

Ho. 1803

PLAT CLOSUPE; ONE FOOT IN 140,000 FEET.

DECEMBER 19, 2001

